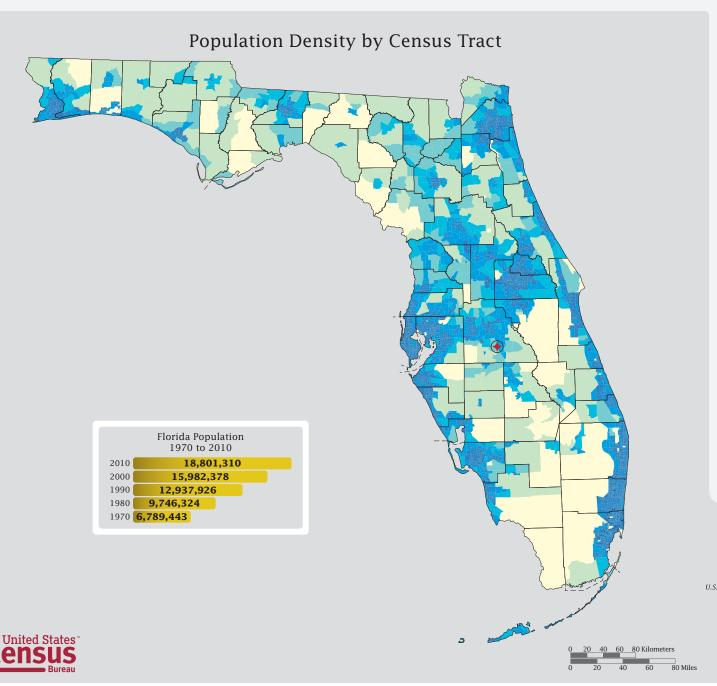
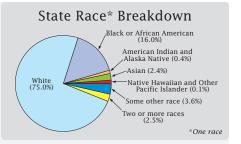
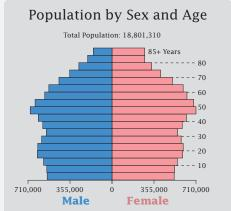
# 2010 Census: Florida Profile

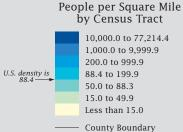




Hispanic or Latino (of any race) makes up **22.5%** of the state population.







Florida Mean Center of Population

## **Florida**

#### **BASIC INFORMATION**

2010 Census Population: 18,801,310 (4th)

March 3, 1845 (27th) Became a State: Land Area: 53,624.8 square miles (26th) **Bordering States:** Alabama, Georgia

Density: 350.6 persons per square mile (8th) Abbreviation: FL Capital: Tallahassee ANSI/FIPS Code: 12

#### **HISTORY**

The United States acquired the area of Florida from Spain in 1819, although the area was not formally transferred until 1821. Florida Territory was organized on March 30, 1822, with generally the same boundary as the present state. Florida was admitted to the Union on March 3, 1845, as the 27th state.

Census data for Florida are available beginning with the 1830 census.

Data for the legally established state of Florida are available beginning with the 1850 census.

#### AMERICAN INDIAN AREAS

Florida has 10 federally recognized American Indian areas. There are seven reservations, one with associated off-reservation trust land. Two areas consist of trust lands only. There is also one off-reservation trust land associated with a reservation in Alabama.

### METROPOLITAN AND MICROPOLITAN STATISTICAL AREAS AND RELATED STATISTICAL AREAS

Florida has 20 metropolitan statistical areas, 10 micropolitan statistical areas, 3 metropolitan divisions, and 3 combined statistical areas.

#### **COUNTIES**

There are 67 counties in Florida. With the exception of Duval County, each county is governed by a board of county commissioners.

#### **COUNTY SUBDIVISIONS**

There are 316 county subdivisions in Florida. They are all census county divisions (CCDs), which are delineated for statistical purposes, have no legal function, and are not governmental units.

#### **PLACES**

Florida has 920 places; 411 incorporated places and 509 census designated places. The incorporated places consist of 268 cities, 124 towns, and 19 villages.

Geographic Entities	2010 Census	Census 2000
American Indian / Alaska Native / Native Hawaiian Area	10	10
Block Groups	11,442	9,112
Census Blocks	484,481	362,499
Census Tracts	4,245	3,154
Congressional Districts (108th -112th)	25	25
Counties and Equivalent	67	67
County Subdivisions	316	299
Places	920	888
State Legislative Districts (Lower)	120	N/A
State Legislative Districts (Upper)	40	N/A
Unified School Districts	67	67
Voting Districts	9,435	N/A

Features	2010 Census
Address Range-Feature Names	2,346,217
Address Ranges	2,016,630
Area Landmarks	1,849
Area Water	95,470
Edges	2,757,691
Feature Names	2,479,564
Linear Water	160,847
Point Landmarks	21,702
Primary and Secondary Roads	18,365
Roads	816,953
Topological Faces	880,223
Topological Faces-Area Hydrography	150,974
Topological Faces-Area Landmark	15,601

Call: (301) 763-1128

